

Block :A1 (BALAKRISHNAN)

Floor Name	Total Built Up Area		Deductions (Area in Sq.mt.)					Total FAR Area	Tnmt (No.)
	(Sq.mt.)	StairCase	Lift	Lift Machine	Void	Parking	Resi.	(Sq.mt.)	
Terrace Floor	6.17	4.37	0.00	1.80	0.00	0.00	0.00	0.00	00
Second Floor	86.68	0.00	1.80	0.00	4.65	0.00	80.23	80.23	01
First Floor	86.68	0.00	1.80	0.00	4.65	0.00	80.23	80.23	01
Ground Floor	86.68	0.00	1.80	0.00	4.65	0.00	80.23	80.23	01
Stilt Floor	75.21	0.00	1.80	0.00	0.00	70.78	0.00	2.63	00
Total:	341.42	4.37	7.20	1.80	13.95	70.78	240.69	243.32	03
Total Number of Same Blocks :	1								
Total:	341.42	4.37	7.20	1.80	13.95	70.78	240.69	243.32	03

SCHEDULE OF JOINERY:

BLOCK NAME	NAME	LENGTH	HEIGHT	NOS				
A1 (BALAKRISHNAN)	D1	0.75	2.10	09				
A1 (BALAKRISHNAN)	D	0.90	2.10	12				
A1 (BALAKRISHNAN)	MD	1.05	2.10	03				
SCHEDULE OF JOINERY:								

BLOCK NAME	NAME	LENGTH	HEIGHT	NOS
A1 (BALAKRISHNAN)	V	1.00	1.00	09
A1 (BALAKRISHNAN)	W1	1.50	1.50	21
A1 (BALAKRISHNAN)	W	2.00	1.50	06

UnitBUA Table for Block :A1 (BALAKRISHNAN)

FLOOR	Name	UnitBUA Type	UnitBUA Area	Carpet Are
GROUND FLOOR PLAN	SPLIT TENEMENT GF	FLAT	72.66	64.
TYPICAL - 1& 2 FLOOR PLAN	SPLIT TENEMENT FF SF	FLAT	72.66	64.
Total:	-	-	217.98	194.1

Block USE/SUBUSE Details

Block Name	Block Use	Block SubUse	Block S
1 (BALAKRISHNAN)	Residential	Plotted Resi development	Bldg upto 1

Required Parking(Table 7a)

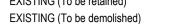
Block	Туре	SubUse	Area	Units		
Name	туре	Subuse	(Sq.mt.)	Reqd.	Pro	
A1 (BALAKRISHNAN)	Residential	Plotted Resi development	50 - 225	1	-	
	Total :		-	-	-	
Parking Ch	eck (Ta	ıble 7b)				

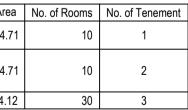
ig C

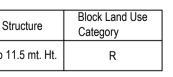
Vehicle Type	Re		
venicie Type	No.	Area (Sq.mt.)	No.
Car	3	41.25	3
Total Car	3	41.25	3
TwoWheeler	-	13.75	0
Other Parking	-	-	-
Total		55.00	

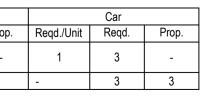
COLOR IND

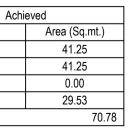
PLOT BOUNDAF ABUTTING ROAD PROPOSED WOR EXISTING (To be











Approval Condition :

This Plan Sanction is issued subject to the following conditions

1.Sanction is accorded for the Residential Building at 666 , HMT LAYOUT 2ND CROSS

BANGALORE, Bangalore. a).Consist of 1Stilt + 1Ground + 2 only.

2.Sanction is accorded for Residential use only. The use of the building shall not be deviated to any

other use. 3.70.78 area reserved for car parking shall not be converted for any other purpose. 4.Development charges towards increasing the capacity of water supply, sanitary and power main

has to be paid to BWSSB and BESCOM if any. 5.Necessary ducts for running telephone cables, cubicles at ground level for postal services & space for dumping garbage within the premises shall be provided. 6.The applicant shall INSURE all workmen involved in the construction work against any accident

/ untoward incidents arising during the time of construction. 7. The applicant shall not stock any building materials / debris on footpath or on roads or on drains.

The debris shall be removed and transported to near by dumping yard. 8. The applicant shall maintain during construction such barricading as considered necessary to prevent dust, debris & other materials endangering the safety of people / structures etc. in & around the site.

9. The applicant shall plant at least two trees in the premises. 10.Permission shall be obtained from forest department for cutting trees before the commencement

of the work. 11.License and approved plans shall be posted in a conspicuous place of the licensed premises. The building license and the copies of sanctioned plans with specifications shall be mounted on

a frame and displayed and they shall be made available during inspections. 12.If any owner / builder contravenes the provisions of Building Bye-laws and rules in force, the Architect / Engineer / Supervisor will be informed by the Authority in the first instance, warned in the second instance and cancel the registration if the same is repeated for the third time. 13. Technical personnel, applicant or owner as the case may be shall strictly adhere to the duties and responsibilities specified in Schedule - IV (Bye-law No. 3.6) under sub section IV-8 (e) to (k). 14. The building shall be constructed under the supervision of a registered structural engineer

A 15.On completion of foundation or footings before erection of walls on the foundation and in the case of columnar structure before erecting the columns "COMMENCEMENT CERTIFICATE" shall be obtained. 16.Drinking water supplied by BWSSB should not be used for the construction activity of the building. 17. The applicant shall ensure that the Rain Water Harvesting Structures are provided & maintained in good repair for storage of water for non potable purposes or recharge of ground water at all times having a minimum total capacity mentioned in the Bye-law 32(a).

18. If any owner / builder contravenes the provisions of Building Bye-laws and rules in force, the authority will inform the same to the concerned registered Architect / Engineers / Supervisor in the first instance, warn in the second instance and cancel the registration of the professional if the same is repeated for the third time.

19. The Builder / Contractor / Professional responsible for supervision of work shall not shall not materially and structurally deviate the construction from the sanctioned plan, without previous approval of the authority. They shall explain to the owner s about the risk involved in contravention of the provisions of the Act, Rules, Bye-laws, Zoning Regulations, Standing Orders and Policy Orders of the BBMP

20.In case of any false information, misrepresentation of facts, or pending court cases, the plan sanction is deemed cancelled.

Special Condition as per Labour Department of Government of Karnataka vide ADDENDUM (HosadaagiHoodike) Letter No. LD/95/LET/2013, dated: 01-04-2013 :

1.Registration of Applicant / Builder / Owner / Contractor and the construction workers working in the construction site with the "Karnataka Building and Other Construction workers Welfare Board"should be strictly adhered to

2. The Applicant / Builder / Owner / Contractor should submit the Registration of establishment and list of construction workers engaged at the time of issue of Commencement Certificate. A copy of the same shall also be submitted to the concerned local Engineer in order to inspect the establishment and ensure the registration of establishment and workers working at construction site or work place. 3. The Applicant / Builder / Owner / Contractor shall also inform the changes if any of the list of workers engaged by him.

4.At any point of time No Applicant / Builder / Owner / Contractor shall engage a construction worker in his site or work place who is not registered with the "Karnataka Building and Other Construction workers Welfare Board".

Note

1.Accommodation shall be provided for setting up of schools for imparting education to the children o f construction workers in the labour camps / construction sites. 2.List of children of workers shall be furnished by the builder / contractor to the Labour Department

which is mandatory. 3.Employment of child labour in the construction activities strictly prohibited.

4. Obtaining NOC from the Labour Department before commencing the construction work is a must. 5.BBMP will not be responsible for any dispute that may arise in respect of property in question. 6.In case if the documents submitted in respect of property in question is found to be false or fabricated, the plan sanctioned stands cancelled automatically and legal action will be initiated.

FAR & Tenement Details

Block	No. of Same Bldg		Deductions (Area in Sq.mt.)					Proposed FAR Area (Sq.mt.)	Total FAR Area	Tnmt (No.)
	Came Didg	(Sq.mt.)	StairCase	Lift	Lift Machine	Void	Parking	Resi.	(Sq.mt.)	
A1 (BALAKRISHNAN)	1	341.42	4.37	7.20	1.80	13.95	70.78	240.69	243.32	03
Grand Total:	1	341.42	4.37	7.20	1.80	13.95	70.78	240.69	243.32	3.00

the Assistant Director of town planning (EAST) on date:06/02/2020
vide lp number: BBMP/Ad.Com./FST/1373/19-20 subject
to terms and conditions laid down along with this building plan approval.

Validity of this approval is two years from the date of issue.



ASSISTANT DIRECTOR OF TOWN PLANNING (EAST

BHRUHAT BENGALURU MAHANAGARA PALIKE

AREA STATEMENT (BBMP)	VERSION NO.: 1.0.
AREA STATEMENT (BBMF)	VERSION DATE: 07
PROJECT DETAIL:	
Authority: BBMP	Plot Use: Residentia
Inward_No: BBMP/Ad.Com./EST/1373/19-20	Plot SubUse: Plotted
Application Type: Suvarna Parvangi	Land Use Zone: Res
Proposal Type: Building Permission	Plot/Sub Plot No.: 6
Nature of Sanction: New	PID No. (As per Kha
Location: Ring-II	Locality / Street of th
Building Line Specified as per Z.R: NA	
Zone: East	
Ward: Ward-020	
Planning District: 203-Malleswaram	
AREA DETAILS:	
AREA OF PLOT (Minimum)	(A)
NET AREA OF PLOT	(A-Deductions)
COVERAGE CHECK	
Permissible Coverage area (75.	,
Proposed Coverage Area (53.9	
Achieved Net coverage area (5	
Balance coverage area left (21	.01 %)
FAR CHECK	
Permissible F.A.R. as per zonin	•••
Additional F.A.R within Ring I a	
Allowable TDR Area (60% of Pe	,
Premium FAR for Plot within Im	pact Zone (-)
Total Perm. FAR area (1.75)	
Residential FAR (98.92%)	
Proposed FAR Area	
Achieved Net FAR Area (1.75))
Balance FAR Area (0.00)	
BUILT UP AREA CHECK	
Proposed BuiltUp Area	
Achieved BuiltUp Area	

Approval Date : 02/

Payment Details

	Sr No.	Challan	Receipt	Amo	
0	DI INO.	Number	Number	Anto	
	1	BBMP/34527/CH/19-20	BBMP/34527/CH/19-20		
		No.		Hea	
		1	S		
-					

NEX								
D							N ·	
RK (COVERAG	⊧E AREA)						CONT.	1.100
e demolished)							SCALE :	1:100
BMP)]
	I	VERSION DAT						-
72/10 20		Plot Use: Resid Plot SubUse: P	lential lotted Resi devel	opment				-
73/19-20 na Parvangi Permission		Land Use Zone Plot/Sub Plot N	: Residential (Ma	ain)				
/		PID No. (As pe	r Khata Extract):					-
as per Z.R: NA		Locality / Street	t of the property:	HIMT LAYOU	I ZND	CRUSS BANG	ALORE	
alleswaram							SQ.MT.	
mum)		(A) (A-Deductions)					139.29 139.29	
ble Coverage ar		,					104.47	
Coverage Area	a (53.99 %)					75.20	-
coverage area le							75.20 29.27	
ole F.A.R. as pe	-		,				243.76	
I F.A.R within R TDR Area (60	-		ated plot -)				0.00	
FAR for Plot wi m. FAR area (1	thin Impac	,					0.00 243.76]
al FAR (98.92%							240.69	1
FAR Area	, ,						243.31 243.31	{
FAR Area(0.00 CK))						0.45	
l BuiltUp Area BuiltUp Area							341.42 341.42	
							01112]
06/2020 3:4	3:25 PM							
allan		eceipt	Amount (INR)	Payment M	aho	Transaction	Payment Date	e Remark
mber 27/CH/19-20		imber 527/CH/19-20	640	Online	oue	Number 9608831291	01/03/2020	
No.			Head crutiny Fee			Amount (INR)	6:17:13 PM Remark	
OWNER /		OLDER'S						
	ADDRES CONT KRISH DSS H	TACT NUM Inan & F Mt Layc	BER : P SUDHA P OUT RT NA	AGAR	666	δ,		
			e Ho Bi	Pro .				
G Road, ł POST/n39	ŚOR 'S Subba I Kodiga 97, Raj alli, Sal	SIGNATU Reddy 39 halli, Saha esh Nilay nakar Nag	7, Rajesh I akar Naga a, K G Roa gar POST	r		- CB	levoj	
	R RES		_ BUILDIN Anganag					
DRAWING	; TITLE :		01-26	29475-0 6-09\$_\$3	30 5	0		
SHEET NO	ר	1	— HMT	LAYOU.	Γ3	UNIT		
	J.	I						

DRAWING	TITLE	:
		-